

Photo 1: View south from field enclosure near highest point of proposed building




Photo 2: View north from field enclosure near highest point of proposed building



Photo 3: View from unclassified dead-end road looking north near existing field entrance





Photo 4: View north from field enclosure near lowest point of proposed building



Photo 5: View south from field enclosure near lowest point of proposed building



Photo 6: View from road near Llawr-y-neuadd



Photo 7: View east at junction with A40 showing section of hedge for relocation/replanting






Photo 8: View north from Hedge 4



Photo 9: View south from high point in field near Hedge 4




Photo 10: View north from car park of The Cottage Inn





Photo 11: View from Dinefwr Castle



Photo 12 View west from allotments adjacent to Home Farm Dinefwr Park



Photo 13 Home Farm Dinefwr Park

Photo Sheet 4

Mackley Davies Associates Ltd landscape architecture . environmental planning pensaerniaeth tirwedd . cynllunio amgylcheddol





Photo 14: View from nearest public access point to Cefn Rhiwlas iron age enclosure towards the site & adjacent roadside hedgerows





Photo 15: View from nearest public access point to Cae Castell iron age enclosure towards the site & adjacent roadside hedgerows

